

建制

Matt Peters || Greg Bunce Ernie Grover





ASATCH MOUNTAIN

vay

Utah's Current State of Affairs

Snyderville





Holladay

Technical Stuff

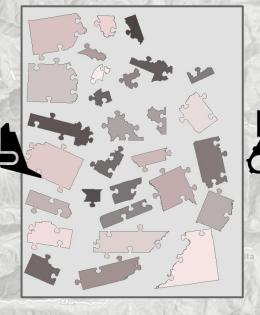


Utah's State Geographic Information Database - established 1991 -

Jordan

LOCATION MATTERS









WASATCH FRONT REGIONAL COUNCIL



Snyderville


Ten NG911 GIS Traps

• 911 should not drive the entire statewide data model

Neglecting the ETL

South Salt Lake

- MuNot sharing domains in core datasets that need validation.
- Disregarding local vernacular



Get those ESN numbers in your road centerline data!

Snyderville

in terlak en

ASATCH MOUNTAIN

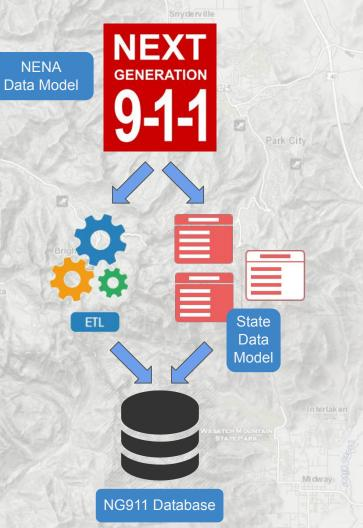
Ten NG911 GIS Traps

- 911 should not drive the entire statewide data model
- Neglecting the ETL
- MNot sharing domains in core datasets that need validation.
- Disregarding local vernacular
- Losing sight of the data stewards
- Bringing WG84 (reference system) in house
- Expecting cooperation from jurisdictions who are not receiving 911 compensation
- Assuming the call routing data matches the PSAP data
- Assuming it's a technical issue
- Getting the ALI and MSAG data is simple

Sandy

Drap





Ten NG911 GIS Traps

- 911 should not drive the entire statewide data model
- Neglecting the ETL
- Not sharing domains in core datasets that need validation
- Disregarding local vernacular
- Losing sight of the data stewards
- Bringing WG84 (reference system) in house
- Expecting cooperation from jurisdictions who are receiving 911 compensation
- Assuming the call routing data matches the PSAP
- Assuming it's a technical issue
- Getting the ALI and MSAG data is simple

St. George or SAINT GEORGE ?





123

Ten NG911 GIS Traps

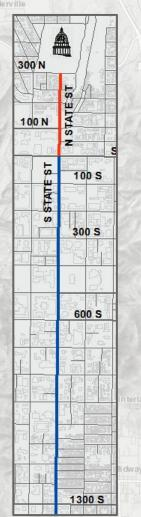
- 911 should not drive the entire statewide data model
- Neglecting the ETL
- MNot sharing domains in core datasets that need validation
- Disregarding local vernacular
- Losing sight of the data stewards
- Bringing WG8
- Expecting coo receiving 911
- Assuming the
- Assuming it's
 Getting the AL







- Forty-Five Hundred South (E 4500 S)
- Twenty-First (E 2100 S)

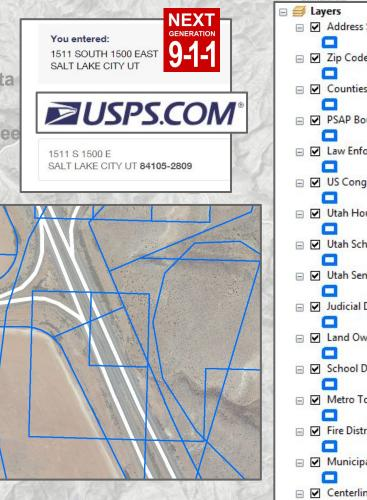


UTAH AGRO LOCATION MATTERS

Ten NG911 GIS Traps

- 911 should not drive the entire statewide data
- Neglecting the ETL
- MuNot sharing domains in core datasets that nee
- Disregarding local vernacular
- Losing sight of the data stewards
- Bringing WG84 (reference system) in h







Ten NG911 GIS Traps

- 911 should not drive the entire statewide data model
- Neglecting the ETL
- ^{Mu}Not sharing domains in core datasets that need validation
- Disregarding local vernacular
- Losing sight of the data stewards

Bringing WG84 (reference system) in house

- Expecting cooperation from jurisdictions who are not receiving 911 comp Calculate Geometry
- Assuming the call
 Assuming it's a tec
 Getting the ALI and

Sandy

You are trying to calculate Area, Length, or Perimeter using a geographic coordinate system (GCS). The selected property cannot be calculated using a GCS, because all geometric calculations in ArcGIS currently use planimetric algorithms. In order to calculate Area, Length, or Perimeter you need to use a projected coordinate system (PCS).

X

For more information press the Help button on the dialog.

Drap





Snyderville

Ten NG911 GIS Traps

- 911 should not drive the entire statewide data model
- Neglecting the ETL
- MNot sharing domains in core datasets that need validation
- Disregarding local vernacular
- Losing sight of the data stewards
- Bringing WG84 (reference system) in house
- Expecting cooperation from jurisdictions who are not receiving 911 compensation
- Assuming the call routing data matches the P
- Assuming it's a technical issue
- Getting the ALI and MSAG data is simple







No and a second

Ten NG911 GIS Traps

- 911 should not drive the entire statewide data model
- Neglecting the ETL
- MuNot sharing domains in core datasets the
- Disregarding local vernacular
- Losing sight of the data stewards
- Bringing WG84 (reference system) in house
- Expecting cooperation from jurisdictions who are receiving 911 compensation
- Assuming the call routing data matches the PSAP data

DULUTH!!!

Assuming it's a technical issue
 Getting the ALI and MSAG data is simple

Drap



Duluth?? ...never heard of it.

NY.

Midway

Ten NG911 GIS Traps

- 911 should not drive the entire state
- Neglecting the ETL
- ^{Mu}Not sharing domains in core datase
- Disregarding local vernacular
- Losing sight of the data stewards
- Bringing WG84 (reference system)
- Expecting cooperation from jurisdi receiving 911 compensation
- Assuming the call routing data matches the P
- Assuming it's a technical issue

Getting the ALI and MSAG data is simple

TECHNICAL DIFFICULTIES

C Randy Glasbergen



"Tech support says the problem is located somewhere between the keyboard and my chair." - Interlak en

SATCH MOUNTAL STATE PARK

Snyderville



Jorda



Sandy

Draper



WASATCH MOUNTAIL STATE PARK





