Utah and the PLSS Public Lands Survey System

0

N

Mexico §

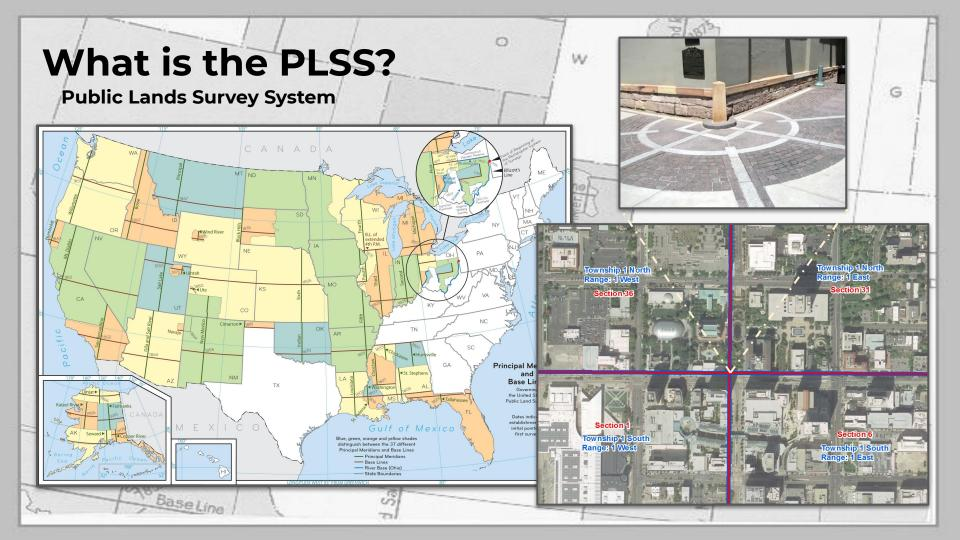
G

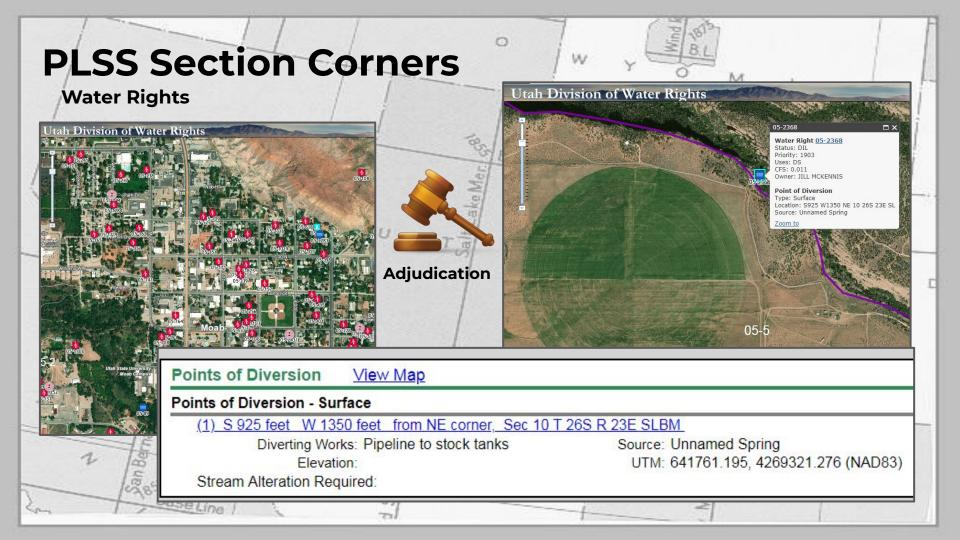
Matt Peters & Greg Bunce Utah Automated Geographic Reference Center

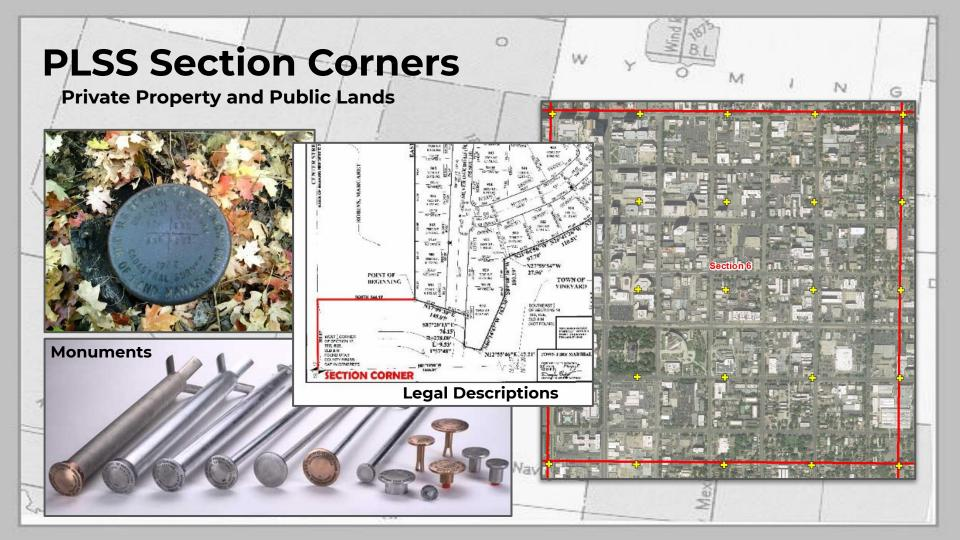
Saur

Navajo B.L

no Mer







PLSS Section Corners

Urban Development

Legal descriptions can be affected in areas that have not been surveyed since the early 1900s

0

G



PLSS Section Corners

0

 N_{c}

G

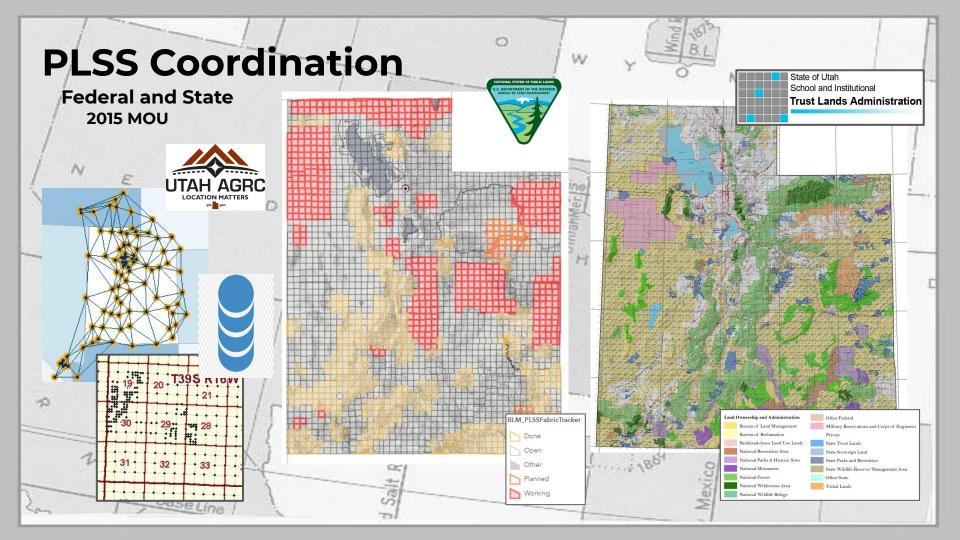
Monument Destruction

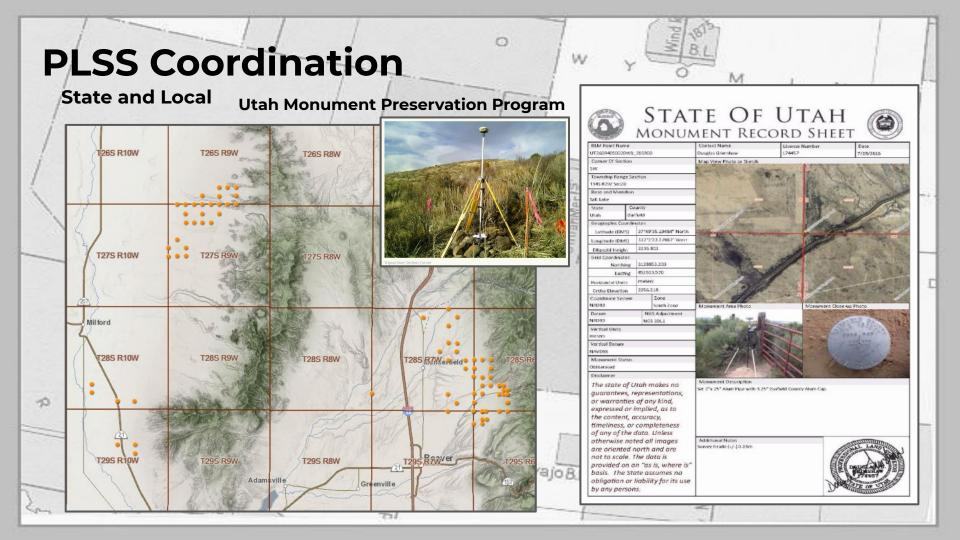
New Road Construction

Property Development

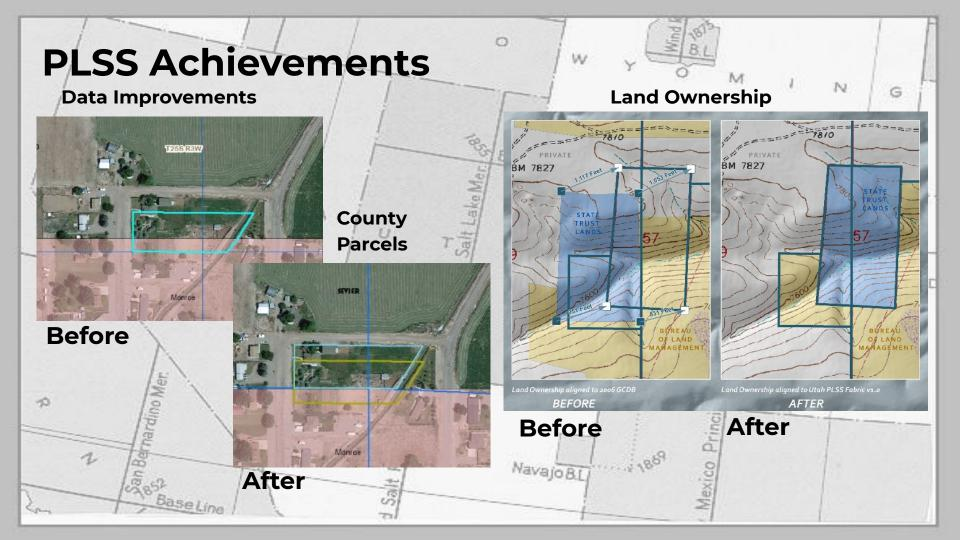
Conservation projects

- Forest fire rehabilitation
 Habitat
 - Habitat remodeling (restoration)









Thank You

38

N

-10

1.

E

v

dino Mer.

BaseLine

8

D

A

0

Base

iasal in

Navajo B.L

w

М

Mexico Pri

N

G

Matt Peters | mpeters@utah.gov Greg Bunce | gbunce@utah.gov Utah Automated Geographic Reference Center

Salt

7.1